

**TOWN OF BABYLON, OFFICE OF HISTORIC SERVICES AND TOWN OF BABYLON HISTORY MUSEUM** 47 W. Main Street, Babylon, NY 11702 (631) 587-3750



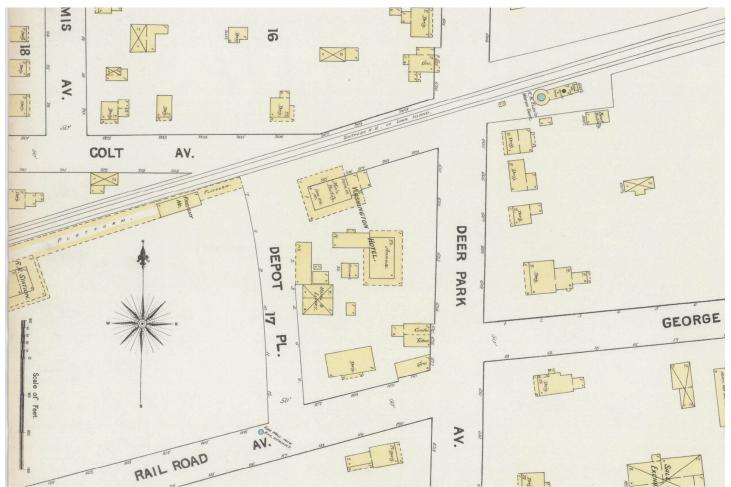
## Map Excerpts



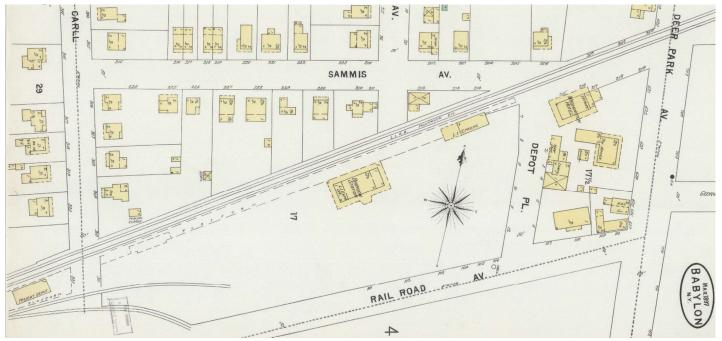
1873 – <u>Atlas of Long Island</u>, NY published by Beers, Comstock & Cline

1888 – <u>Atlas of the towns Babylon, Islip, and south part of Brookhaven in Suffolk County</u>, N.Y. New York, F.W. Beers & Co.; Published by Wendelken & Co.

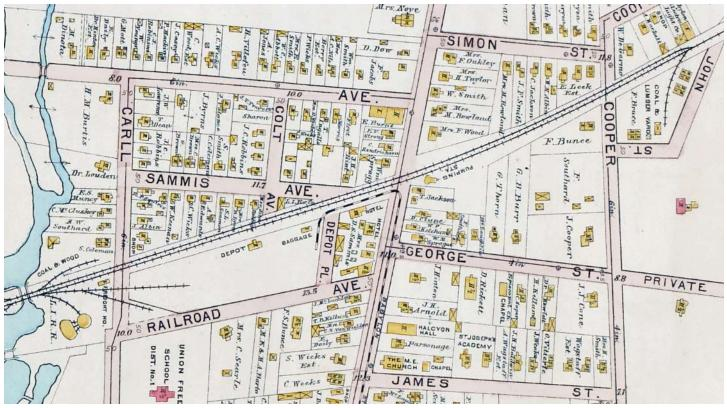
Babylon Railroad Station



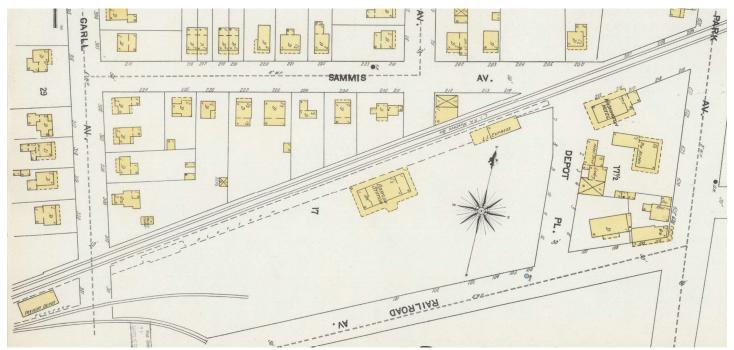
1890, Dec. – Sanborn Map (Sanborn maps may be under copyright restrictions.) The west side of this map page ended at the railroad depot.



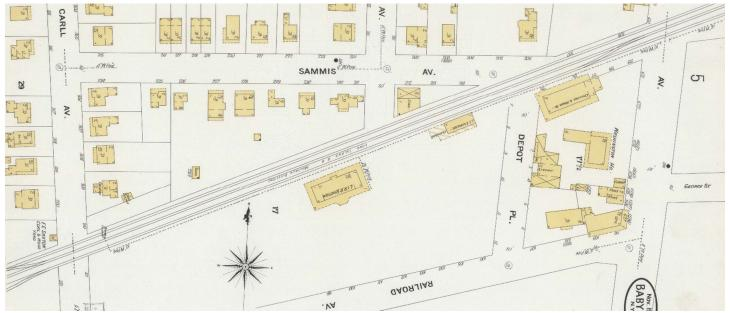
1897, March – Sanborn Map. (Sanborn maps may be under copyright restrictions.)



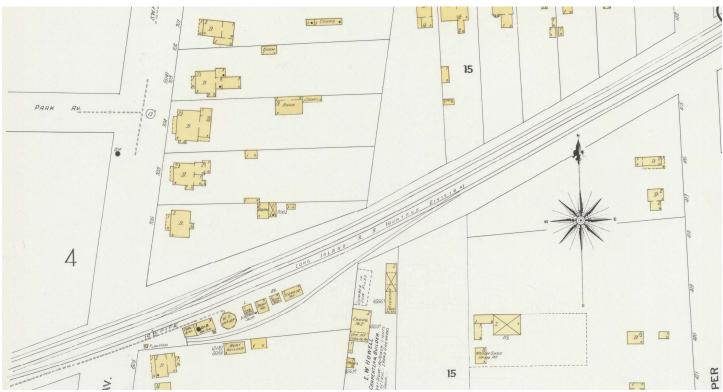
1902 – <u>Atlas of Suffolk County, Long Island</u>, New York, Merritt B. Hyde; Published by E. B. Hyde, 1902-09.



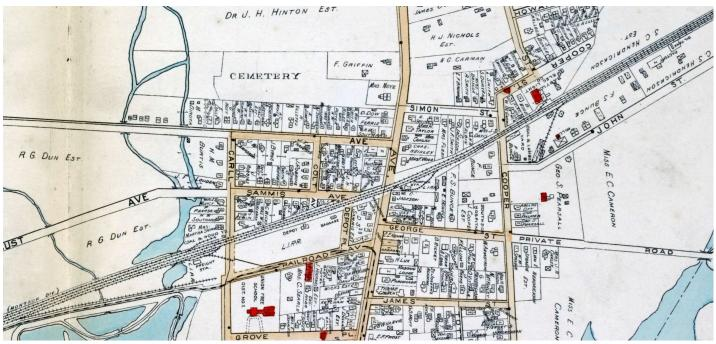
1902, October - Sanborn Map. (Sanborn maps may be under copyright restrictions.)



1908, November (page 4) – Sanborn Map. (Sanborn maps may be under copyright restrictions.)

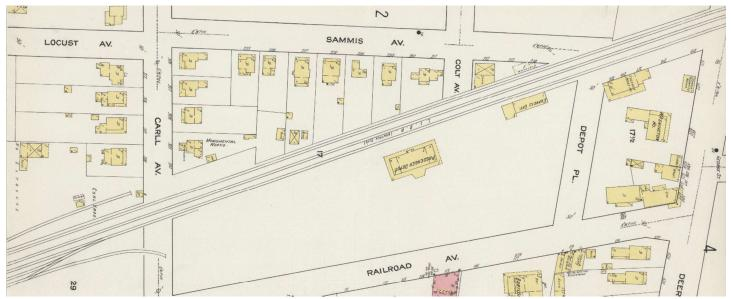


1908, November (page 5) – Sanborn Map. (Sanborn maps may be under copyright restrictions.)

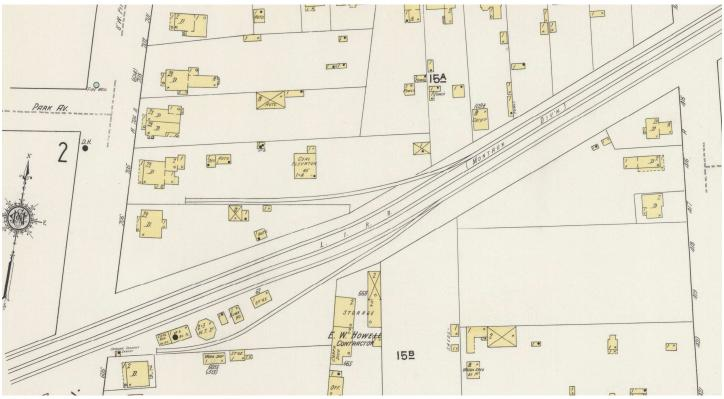


1915 – <u>Atlas of Part of Suffolk County, Long Island</u>, New York, South Side – Ocean Shore, Volume One; Published by E. Belcher Hyde.

Babylon Railroad Station

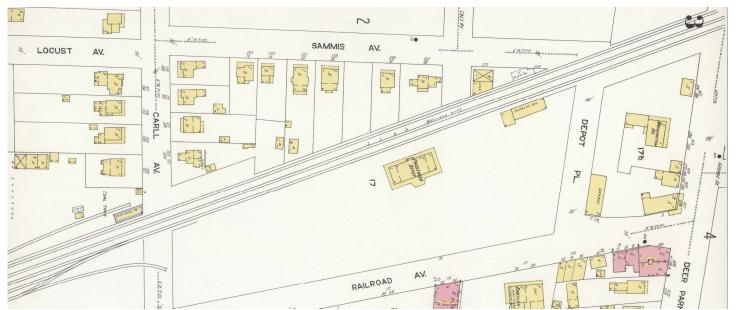


1915, May (page 3) – Sanborn Map. (Sanborn maps may be under copyright restrictions.)

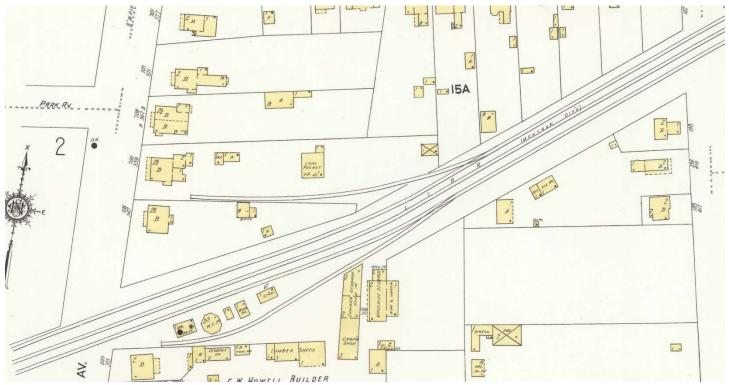


1915, May (page 4) – Sanborn Map. (Sanborn maps may be under copyright restrictions.)

Babylon Railroad Station

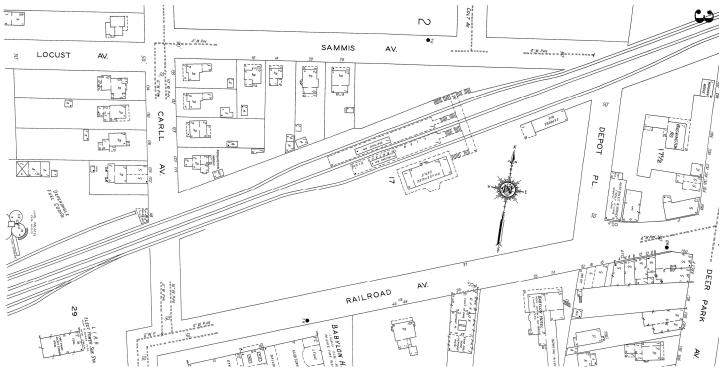


1923, October (page 3) - Sanborn Map. (Sanborn maps may be under copyright restrictions.)

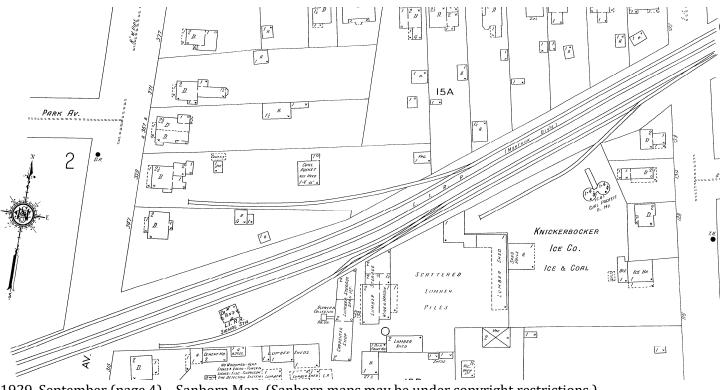


1923, October (page 4) – Sanborn Map. (Sanborn maps may be under copyright restrictions.)

## Babylon Railroad Station

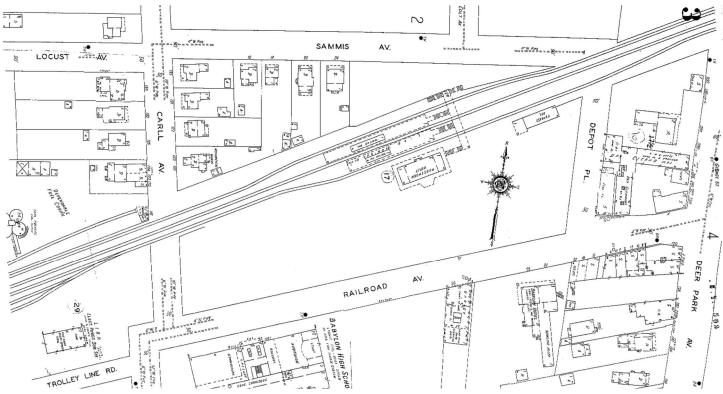


1929, September (page 3) – Sanborn Map. (Sanborn maps may be under copyright restrictions.)

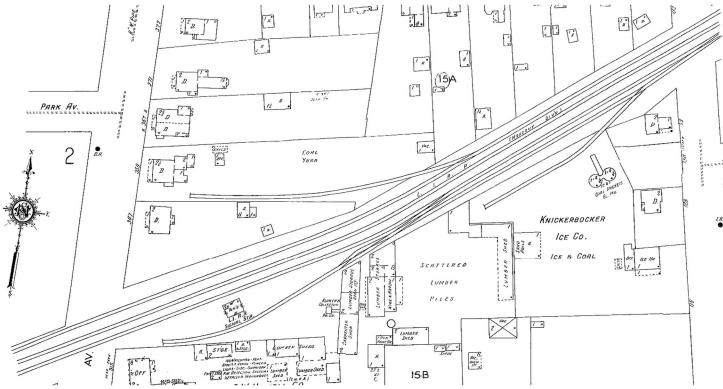


1929, September (page 4) – Sanborn Map. (Sanborn maps may be under copyright restrictions.)

## Babylon Railroad Station



1943, July (page 3) – Sanborn Map. (Sanborn maps may be under copyright restrictions.)



1943, July (page 4) – Sanborn Map. (Sanborn maps may be under copyright restrictions.)