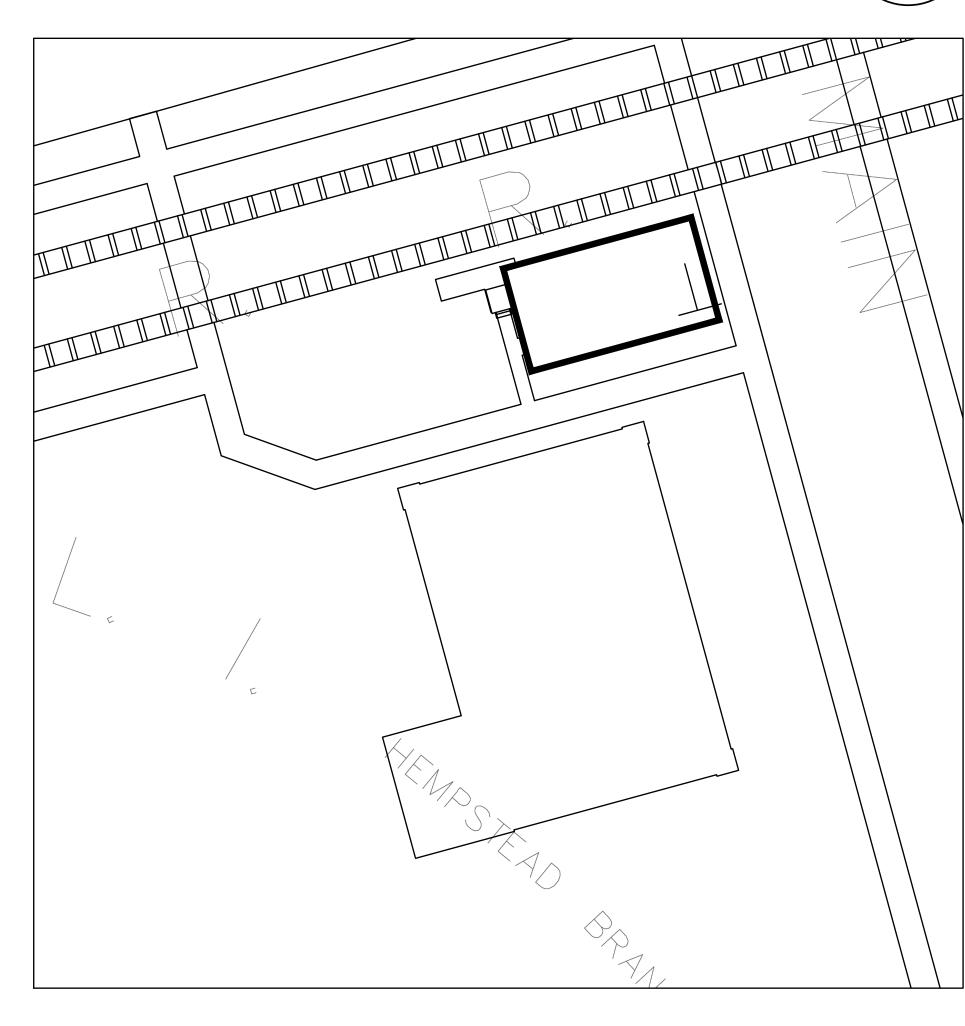
LONG ISLAND RAILROAD NASSAU TOWER MINEOLA, NY 1922

SCALE: 1" = 20' SITE PLAN Above plan from Nassau County Property Tax Maps





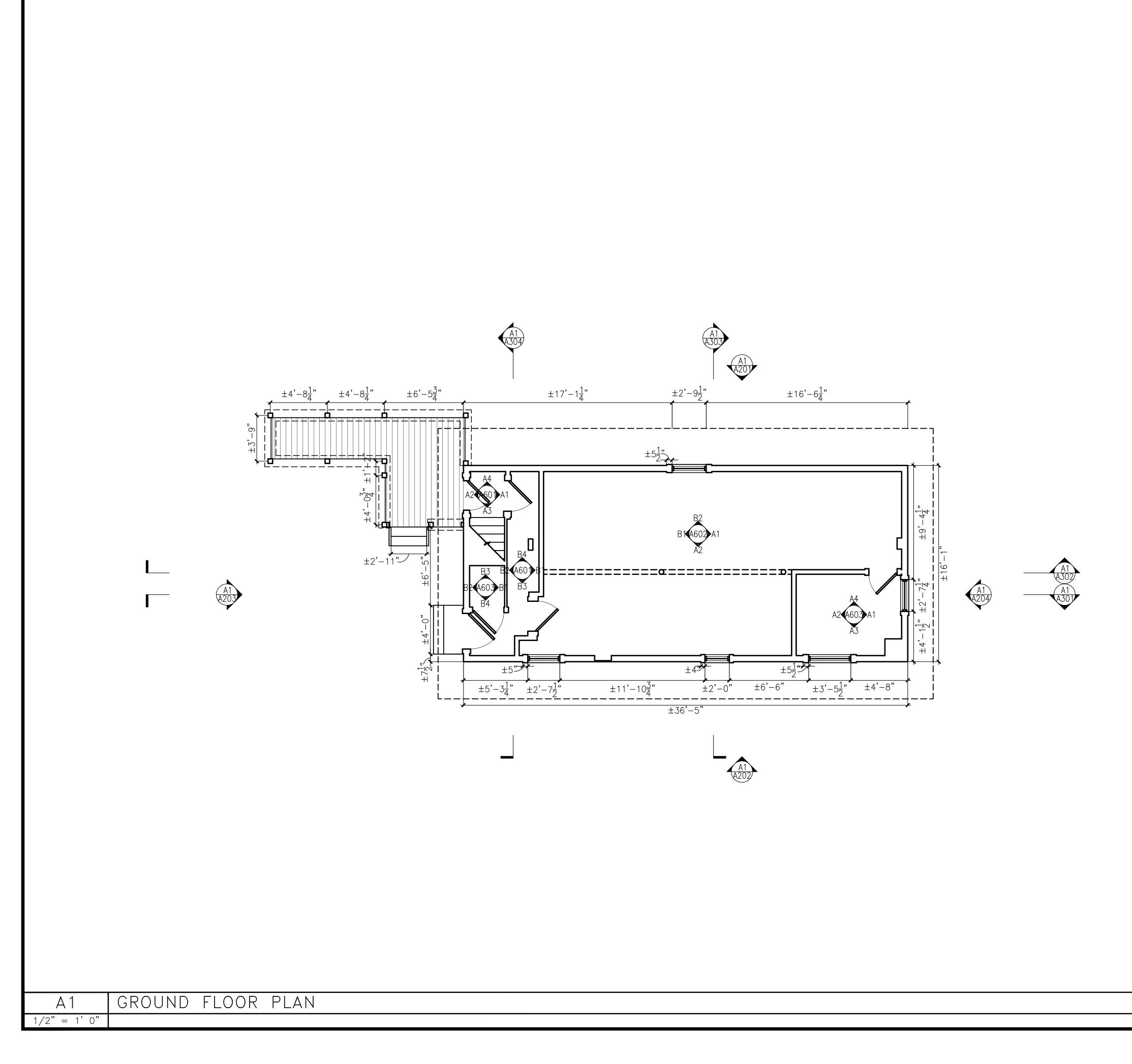
The Nassau Tower remains in use as a signal control tower but soon will be decommissioned as the Long Island Rail Road consolidates interlocking switch signals in the Jamaica Station hub.

The history of the Long Island Rail Road, one of the oldest and busiest railroads in the country, is intricately linked with the growth and development of Long Island. Mineola was and remains a hub of the railroad. The Nassau Tower at Mineola is a rare survivor of a switch tower still serving its original purpose and of the vernacular, wood-frame, hip-roofed structure type used by the Long Island Railroad in the early twentieth century. The tower witnessed the technological advancements of the railroad and is associated with the ambitious expansion and electrification plans of the Long Island Rail Road during one of the company's most productive periods, which permanently influenced local and regional patterns of development.

LIST OF DRAWINGS

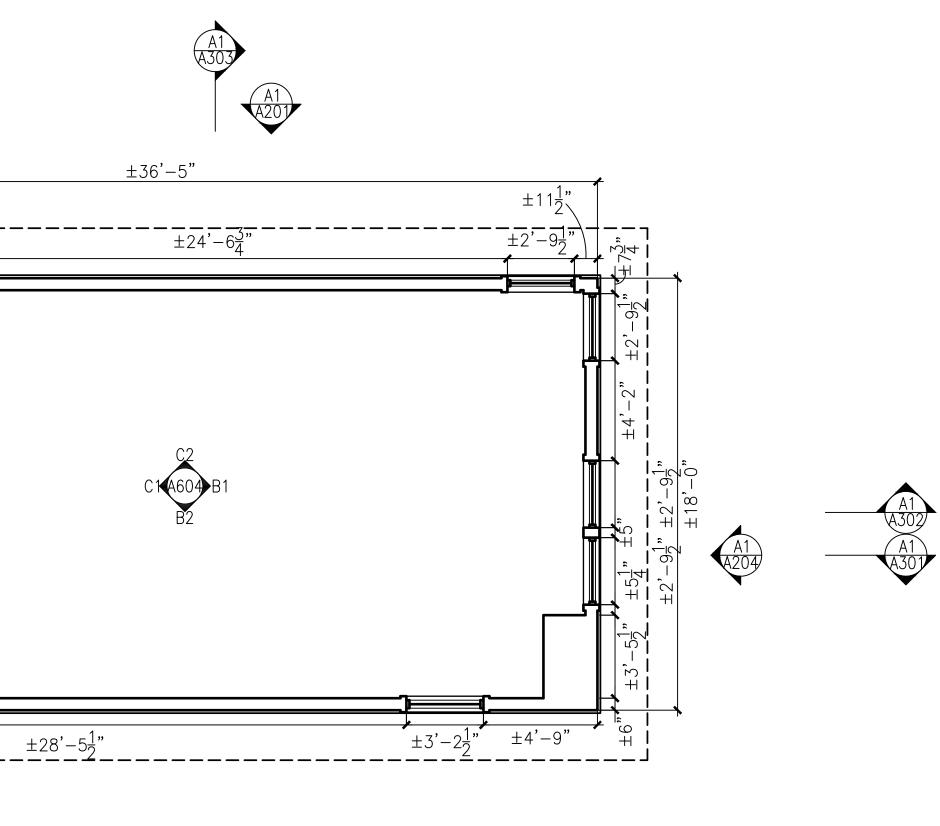
A-001	COVER SHE
A-101	GROUND FI
A-102	SECOND FL
A-103	ROOF PLAN
A-201	NORTH ELE
A-202	SOUTH ELE
A-203	WEST ELE
A-204	EAST ELEV
A-301	TRANSVER
A-302	TRANSVER
A-303	LONGITUDI
A-304	LONGITUDI
A-601 A-602 A-603 A-604	GROUND FI INTERIOR E GROUND FI CLOSET IN 2ND FLOOF 2ND FLOOF INTERIOR E
A-801	REFLECTED
A-802	REFLECTED

	EASTONARCHITECTS 20 WEST 44TH STREET, SUITE 604 NEW YORK, NY 10036 212-779-9570 TEL
AD	OWNERSHIP AND USE OF DOCUMENTS: DRAWINGS AND SPECIFICATIONS AS INSTRUMENTS OF PROFESSIONAL SERVICE ARE AND SHALL REMAIN THE PROPERTY OF THE ARCHITECT. THESE DOCUMENTS ARE NOT TO BE USED IN WHOLE OR IN PART, FOR ANY OTHER PROJECTS OR PURPOSES, OR BY ANY OTHER PARTIES, THAN THOSE PROPERLY AUTHORIZED BY CONTRACT. WITHOUT THE SPECIFIC WRITTEN AUTHORIZATION OF EASTON ARCHITECTS, LLP.
AWINGS	
COVER SHEET	
GROUND FLOOR PLAN SECOND FLOOR PLAN ROOF PLAN	
NORTH ELEVATION SOUTH ELEVATION WEST ELEVATION EAST ELEVATION	
TRANSVERSE SECTION FACING SOUTH TRANSVERSE SECTION FACING NORTH LONGITUDINAL SECTION FACING EAST LONGITUDINAL SECTION FACING WEST	
GROUND FLOOR HALLWAY AND MAIN ROOM INTERIOR ELEVATIONS GROUND FLOOR KITCHENETTE AND WATER CLOSET INTERIOR ELEVATIONS	01 SHPO SUBMISSION 09/11/18
2ND FLOOR MAIN ROOM INTERIOR ELEVATIONS 2ND FLOOR STAIR HALL AND WATER CLOSET INTERIOR ELEVATIONS	PROJECT NASSAU TOWER MEASURED DRAWINGS
REFLECTED CEILING PLAN - GROUND FLOOR REFLECTED CEILING PLAN - 2ND FLOOR	71 MAIN STREET, MINEOLA, NY 11501
REFLECTED CEILING PLAN - ZND FLOOR	MEASURED DRAWINGS COVER PAGE
	SEAL & SIGNATURE DATE: 10/23/18 PROJECT No: 1814 DRAWING BY: TD CHK BY: LE
	DWG No: A-001
	1 OF 18



MATERIAL KEY CONDITION:	GRAPHIC	20 WEST 44TH STREET, SUITE 604 NEW YORK, NY 10036 212-779-9570 TEL	RCHITE	10
	GRAPHIC	OWNERSHIP AND USE OF DOCUMENTS:		
BRICK		DRAWINGS AND SPECIFICATIONS AS INST AND SHALL REMAIN THE PROPERTY OF T NOT TO BE USED IN WHOLE OR IN PART, I BY ANY OTHER PARTIES, THAN THOSE PF WITHOUT THE SPECIFIC WRITTEN AUTHO	HE ARCHITECT THESE DOCU	MENTS AF
ASPHALT SHINGLES				
WOOD SHINGLES				
WOOD				
CONCRETE				
EXTERIOR-GRADE GYPSUM	$\begin{array}{cccccccccccccccccccccccccccccccccccc$			
ASPHALT/GRAVEL FILL				
AREA NOT ACCESSIBLE FOR SURVEY				
ELEMENTS NOT ACCESSIBLE FOR SURVEY				
			BMISSION	09/1
		PROJECT NASSAL MEASURED 71 MAIN STREET, MEASURED	J TOWEF D DRAWINGS MINEOLA, NY 114 D DRAWING	R 501
		PROJECT NASSAL MEASURED 71 MAIN STREET,	J TOWEF D DRAWINGS MINEOLA, NY 114 D DRAWING	C 501 CSS N 10/2 181 TI 181

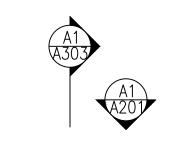
A1 SECOND FLOOR PLAN 1/2" = 1'0"	

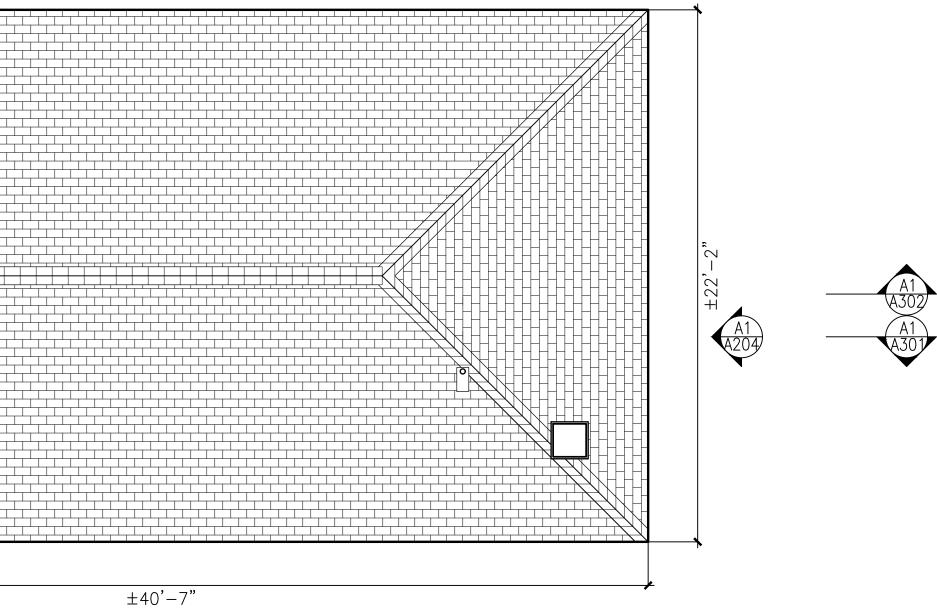


A1 A202

MATERIAL KEY CONDITION:	GRAPHIC	20 WES NEW YC	STONAR 44TH STREET, SUITE 604 PRK, NY 10036 9570 TEL	CHITE	CTS
	GRAPHIC		IIP AND USE OF DOCUMENTS:		
BRICK		AND SHA	IS AND SPECIFICATIONS AS INSTR L. REMAIN THE PROPERTY OF TH E USED IN WHOLE OR IN PART, FC THER PARTIES, THAN THOSE PRC THE SPECIFIC WRITTEN AUTHOR	E ARCHITECT THESE DOC	UMENTS AR
ASPHALT SHINGLES					2
WOOD SHINGLES					
WOOD					
CONCRETE					
EXTERIOR-GRADE GYPSUM	$\begin{array}{cccccccccccccccccccccccccccccccccccc$				
ASPHALT/GRAVEL FILL					
AREA NOT ACCESSIBLE FOR SURVEY					
ELEMENTS NOT ACCESSIBLE FOR SURVEY					
		1			
		01	SHPO SUBN	MISSION	09/1
		01 PROJE		TOWEI	R
		PROJE	NASSAU MEASURED	TOWEI DRAWINGS MINEOLA, NY 11	R 501 GS AN
		PROJE	CT NASSAU MEASURED 71 MAIN STREET, MEASURED SECOND F	TOWEI DRAWINGS MINEOLA, NY 11 DRAWIN LOOR PL/	S 1501 GS
		PROJE	CT NASSAU MEASURED 71 MAIN STREET, MEASURED SECOND F	DRAWINGS DRAWINGS DRAWING DRAWIN DRAWIN DRAWIN DATE: PROJECT NO: DRAWING BY: CHK BY:	R 501 GS AN

		A1 A1 A1
A1 1/2" = 1'0"	ROOF PLAN	



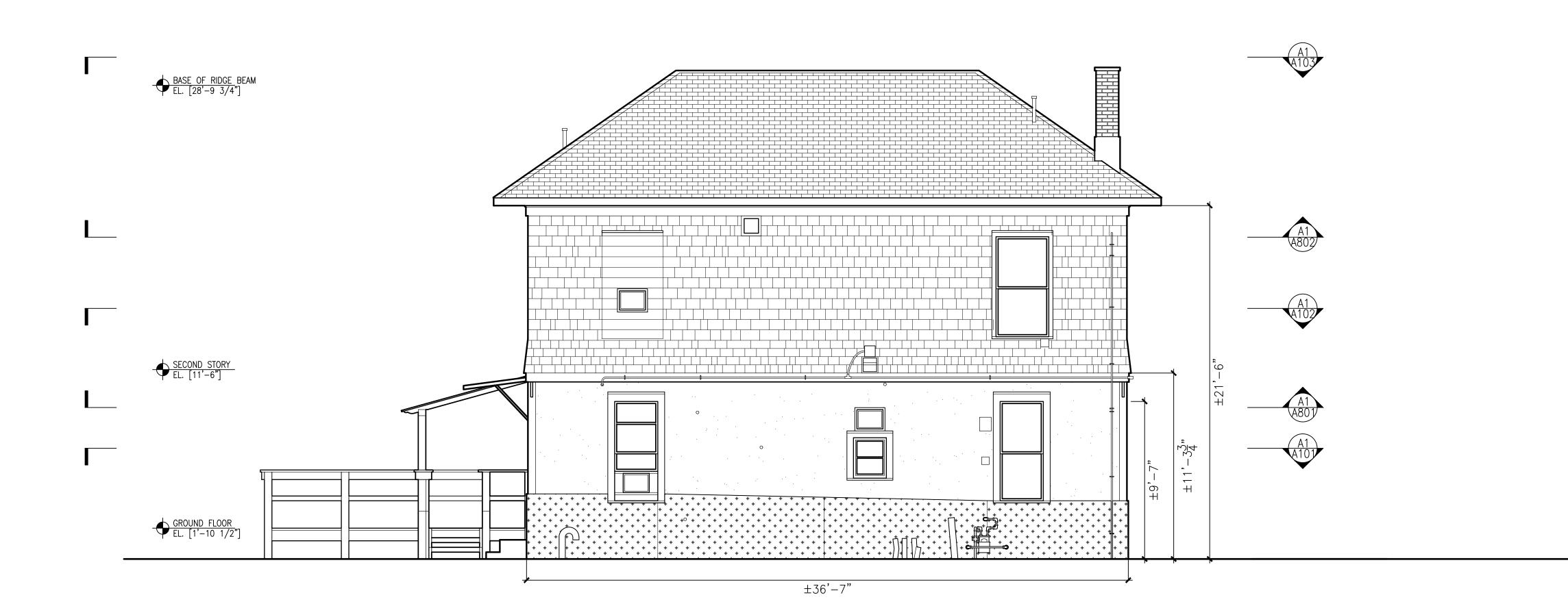


A1 A202

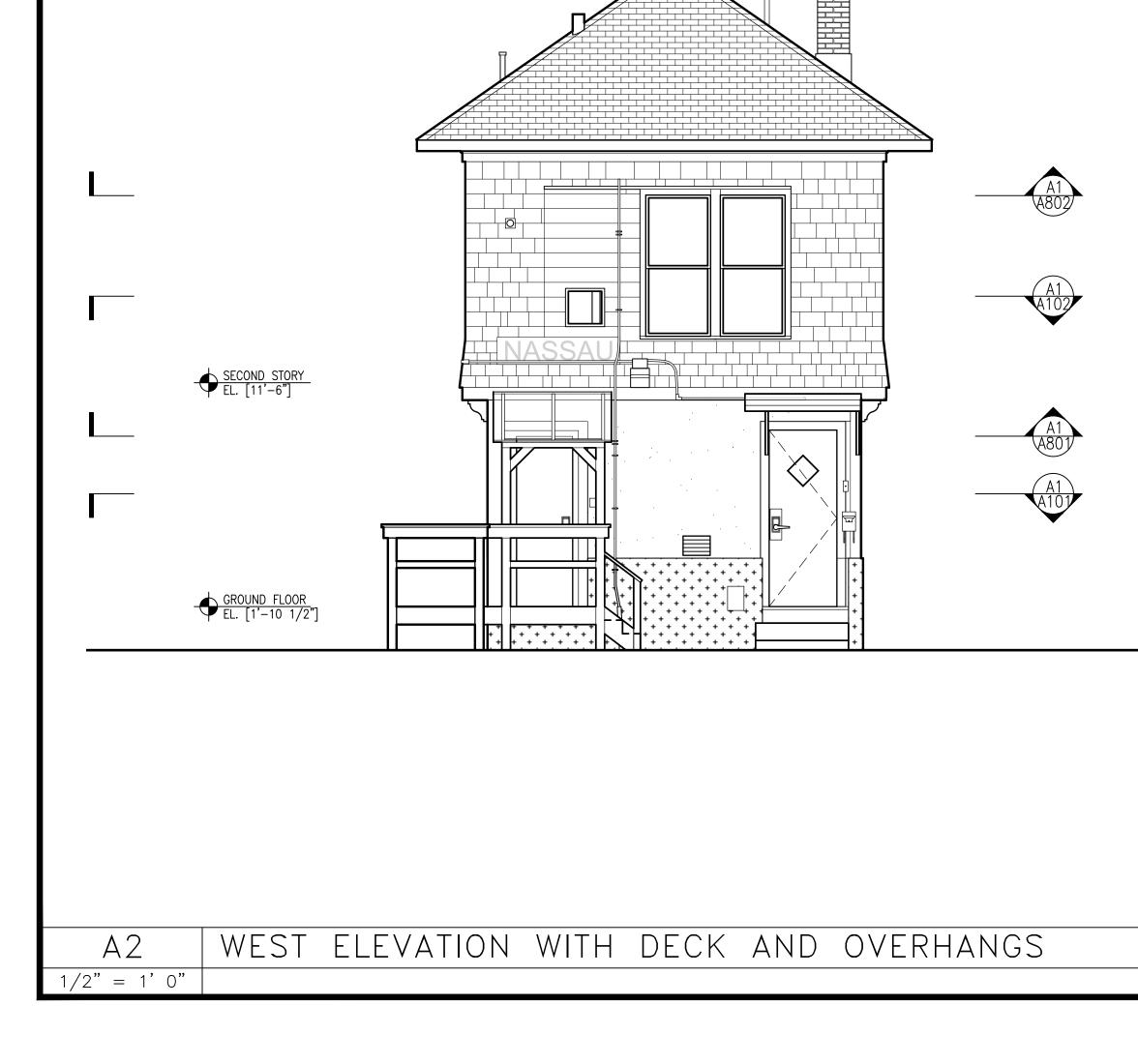
GRAPHIC Second Seco	CONDITION:		20 WEST 44TH STRE NEW YORK, NY 1003 212-779-9570 TEL	ET, SUITE 604		2013
		GRAPHIC		DOCUMENTS:		
ASPHALT SHINGLES	BRICK		AND SHALL REMAIN TH	PROPERTY OF TH	E ARCHITECT THESE	DOCUMENTS ARE
WOOD MMWMM CONCRETE MMWMM ASPHALT/GRAVEL FILL MMWMM AREA NOT ACCESSIBLE Image: Concrete Status FOR SURVEY Image: Concrete Status Image: Concrete Status ELEMENTS NOT ACCESSIBLE FOR SURVEY Image: Concrete Status Image: Concrete Status Image: Concrete Status Image: Concrete Status Image: Concrete Status Image: Concrete Status Image: Concrete Status Image: Concrete Status Image: Concrete Status Image: Concrete Status Image: Concrete Status Image: Concrete Status Image: Concrete Status Image: Concrete Status Image: Concrete Status Image: Concrete Status Image: Concrete Status Image: Concrete Status Image: Concrete Status Image: Concrete Status Image: Concrete Status Image: Concrete Status Image: Concrete Status Image: Concrete Status Image: Concrete Status Image: Concrete Status Image: Concrete Status Image: Concrete Status Image: Concrete Status Image: Concrete Status Image: Concrete Status Image: Concrete Status Image: Concrete Status Image: Concrete Status Image: Concrete Status	ASPHALT SHINGLES			WRITTEN AUTHOR	IZATION OF LASTON A	Kelli le 15, EEL .
	WOOD SHINGLES					
	WOOD	77.101.19/1/101.101.19/1/101.				
	CONCRETE					
	EXTERIOR-GRADE GYPSUM					
	ASPHALT/GRAVEL FILL					
	AREA NOT ACCESSIBLE FOR SURVEY					
PROJECT NASSAU TOWER MEASURED DRAWINGS 71 MAIN STREET, MINEOLA, NY 11501 EXISTING CONDITIONS ROOF PLAN SEAL & SIGNATURE DATE: 10/23/ PROJECT No: 1814 DRAWING BY: TD CHK BY: LE DWG NO:	ELEMENTS NOT ACCESSIBLE FOR SURVEY					
PROJECT NASSAU TOWER MEASURED DRAWINGS 71 MAIN STREET, MINEOLA, NY 11501 EXISTING CONDITIONS ROOF PLAN SEAL & SIGNATURE DATE: 10/23/ PROJECT No: 1814 DRAWING BY: TD CHK BY: LE DWG NO:						
NASSAU TOWER MEASURED DRAWINGS 71 MAIN STREET, MINEOLA, NY 11501 EXISTING CONDITIONS ROOF PLAN SEAL & SIGNATURE DATE: 10/23/ PROJECT No: 1814 DRAWING BY: TD CHK BY: LE DWG No:						
ROOF PLANSEAL & SIGNATUREDATE:10/23/PROJECT NO:1814DRAWING BY:TDCHK BY:LEDWG No:			01	SHPO SUBN	MISSION	09/11/18
DWG No:			PROJECT NAS MEA 71 MAIN	SURED	TOWE DRAWING	ER GS 11501
A-103			PROJECT NAS MEA 71 MAIN EXIS	SSAU SURED STREET, I TING (ROOF	DRAWING BY:	ER GS 11501 ONS 10/23/1 1814 TD
			PROJECT NAS MEA 71 MAIN EXIS	SSAU SURED STREET, I TING (ROOF	DRAWING DRAWING MINEOLA, NY CONDITIC PLAN	ER GS 11501 ONS 10/23/1 1814 TD LE



MATERIAL KEY		EASTONARCHITECTS 20 WEST 44TH STREET, SUITE 604
CONDITION:	GRAPHIC	NEW YORK, NY 10036 212-779-9570 TEL
BRICK		OWNERSHIP AND USE OF DOCUMENTS: DRAWINGS AND SPECIFICATIONS AS INSTRUMENTS OF PROFESSIONAL SERVICE ARE AND SHALL REMAIN THE PROPERTY OF THE ARCHITECT. THESE DOCUMENTS ARE NOT TO BE USED IN WHOLE OR IN PART, FOR ANY OTHER PROJECTS OR PURPOSES, OR BY ANY OTHER PARTIES, THAN THOSE PROPERLY AUTHORIZED BY CONTRACT.
ASPHALT SHINGLES		WITHOUT THE SPECIFIC WRITTEN AUTHORIZATION OF EASTON ARCHITECTS, LLP.
WOOD SHINGLES		
WOOD	??/{0}} <i>!!!!!!!!!!!</i> ?/{{0}}?!!!!??r	
CONCRETE		
EXTERIOR-GRADE GYPSUM	$\begin{array}{c} \cdot & \cdot & \cdot & \cdot & \cdot & \cdot & \cdot \\ + & + & + & + & + & + & + \\ + & + & +$	
ASPHALT/GRAVEL FILL		
AREA NOT ACCESSIBLE FOR SURVEY		
ELEMENTS NOT ACCESSIBLE FOR SURVEY		
		01 SHPO SUBMISSION 09/11/18
		PROJECT NASSAU TOWER MEASURED DRAWINGS 71 MAIN STREET, MINEOLA, NY 11501 MEASURED DRAWINGS NORTH ELEVATION
		SEAL & SIGNATURE DATE: 10/23/18 PROJECT No: 1814 DRAWING BY: TD CHK BY: LE DWG No:
		A-201
		5 OF 18

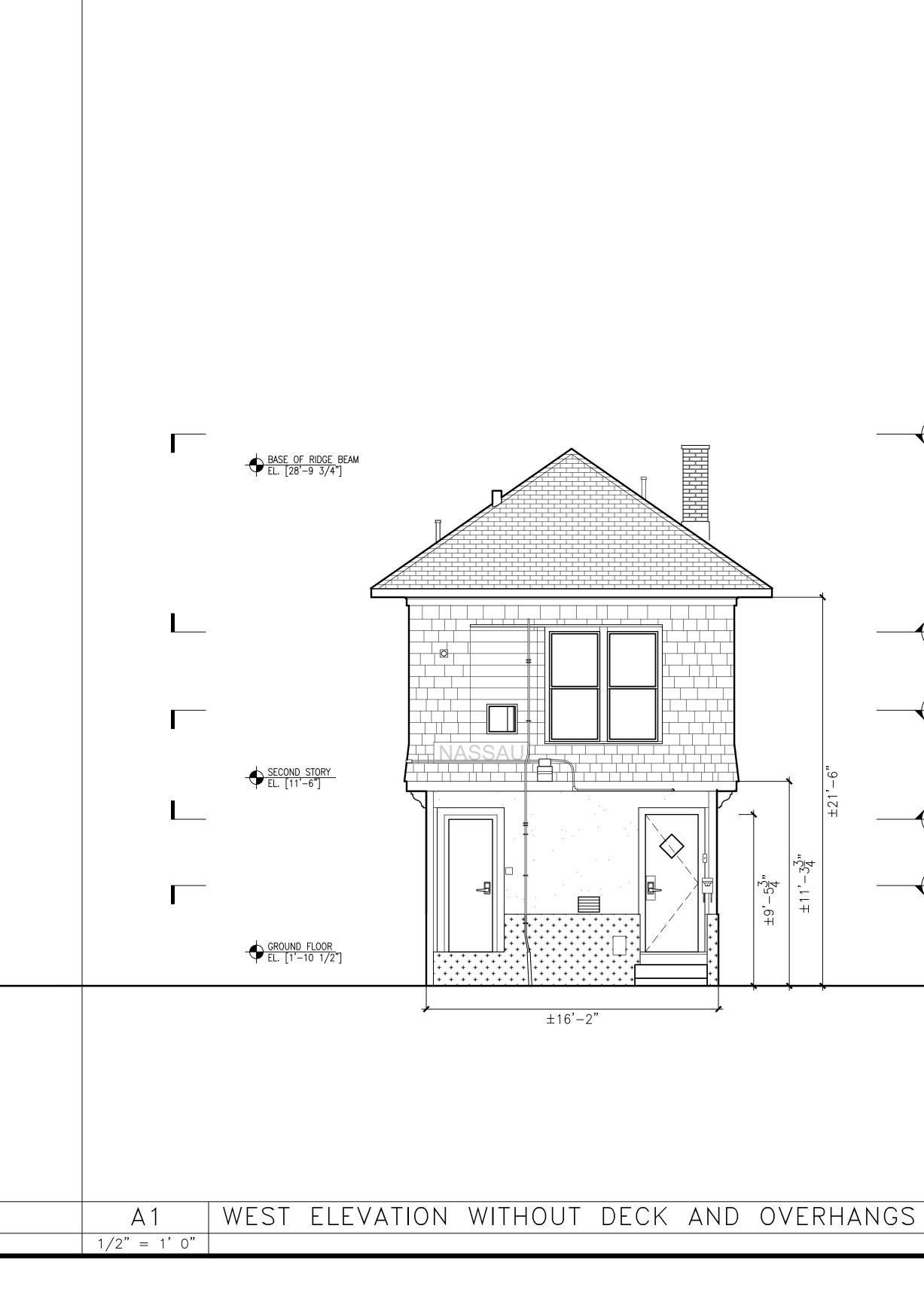


MATERIAL KEY		EASTONARCHITECTS 20 WEST 44TH STREET, SUITE 604
CONDITION:	GRAPHIC	20 WEST 44TH STREET, SUITE 604 NEW YORK, NY 10036 212-779-9570 TEL
BRICK		OWNERSHIP AND USE OF DOCUMENTS: DRAWINGS AND SPECIFICATIONS AS INSTRUMENTS OF PROFESSIONAL SERVICE ARE AND SHALL REMAIN THE PROPERTY OF THE ARCHITECT. THESE DOCUMENTS ARE NOT TO BE USED IN WHOLE OR IN PART, FOR ANY OTHER PROJECTS OR PURPOSES, OR BY ANY OTHER PARTIES, THAN THOSE PROPERLY AUTHORIZED BY CONTRACT.
ASPHALT SHINGLES		WITHOUT THE SPECIFIC WRITTEN AUTHORIZATION OF EASTON ARCHITECTS, LLP.
WOOD SHINGLES		
WOOD	2/18/19/////////////////////////////////	
CONCRETE		
EXTERIOR-GRADE GYPSUM	$\begin{array}{c} \cdot & \cdot \\ \cdot & \cdot &$	
ASPHALT/GRAVEL FILL		
AREA NOT ACCESSIBLE FOR SURVEY		
ELEMENTS NOT ACCESSIBLE FOR SURVEY		
		PROJECT
-		NASSAU TOWER MEASURED DRAWINGS 71 MAIN STREET, MINEOLA, NY 11501 MEASURED DRAWINGS SOUTH ELEVATION
		PROJECT No: 1814 DRAWING BY: TD CHK BY: LE DWG No: A-202
		6 OF 18



BASE OF RIDGE BEAM EL. [28'-9 3/4"]

A1 A103

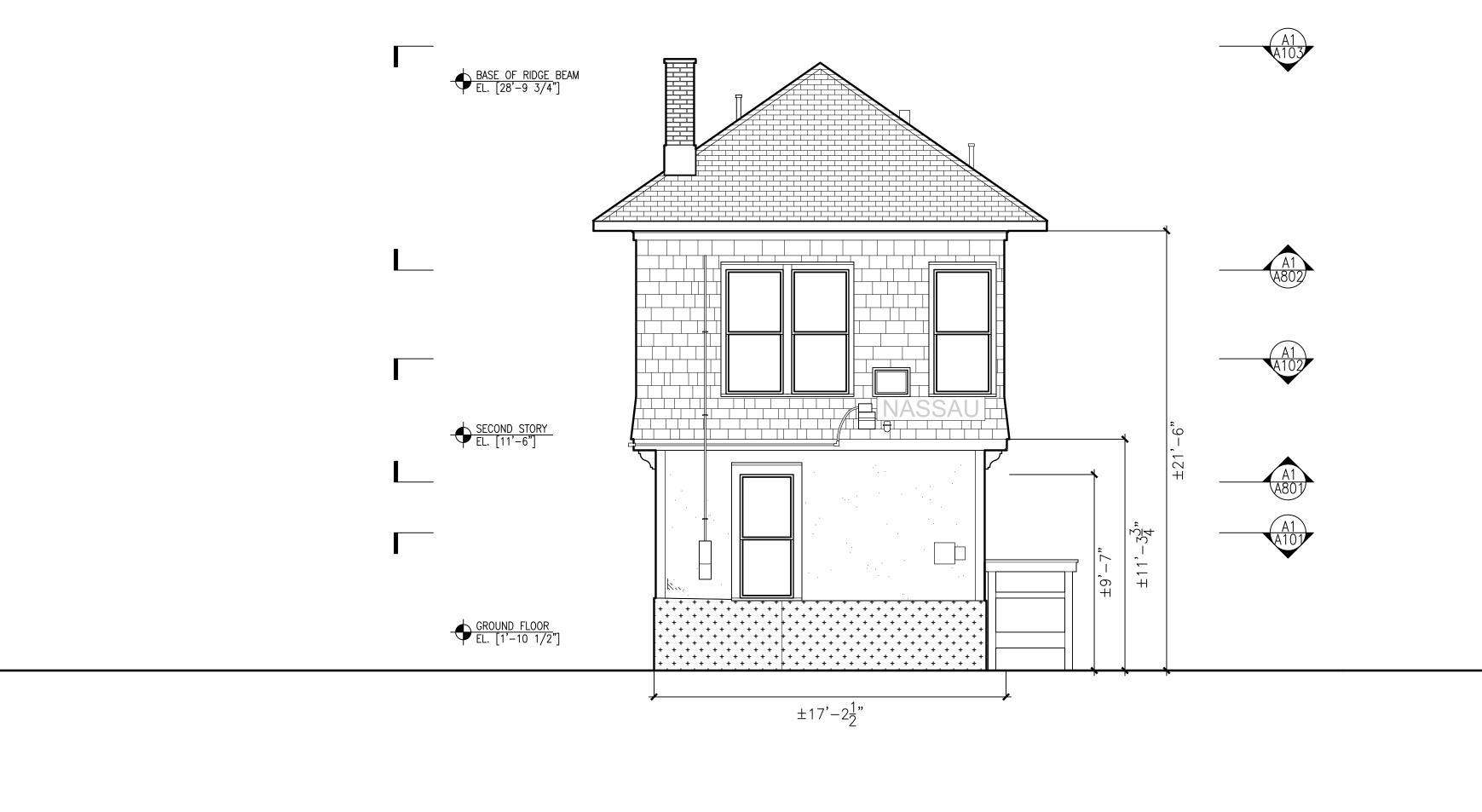


MATERIAL KEY		20 WES	STONAR A STONAR T 44TH STREET, SUITE 604 DRK, NY 10036	CHITE	CTS
CONDITION:	GRAPHIC	212-779	-9570 TEL		
BRICK		DRAWING AND SHA NOT TO F	HIP AND USE OF DOCUMENTS: GS AND SPECIFICATIONS AS INSTF LL REMAIN THE PROPERTY OF TH BE USED IN WHOLE OR IN PART, FO OTHER PARTIES, THAN THOSE PRO I THE SPECIFIC WRITTEN AUTHOR	E ARCHITECT. THESE DOCU OR ANY OTHER PROJECTS OF	JMENTS ARE R PURPOSES OR
ASPHALT SHINGLES		WITHOUT	T THE SPECIFIC WRITTEN AUTHOR	RIZATION OF EASTON ARCHI	TECTS, LLP.
WOOD SHINGLES					
WOOD	?//\\\\\\//\\\//\\\//\\//\\//\\//\\//\\				
CONCRETE					
EXTERIOR-GRADE GYPSUM	' + ' + ' + ' + ' + ' + + + + + + + + + + + +				
ASPHALT/GRAVEL FILL					
AREA NOT ACCESSIBLE FOR SURVEY					
ELEMENTS NOT ACCESSIBLE FOR SURVEY					
		01	SHPO SUBM	MISSION	09/11/18
				MISSION	09/11/18
		PROJE	MEASURED	DRAWINGS	5
			MEASURED		GS
		SEAL	& SIGNATURE	DATE:	

A1 A102

A1 A801

A1 A101



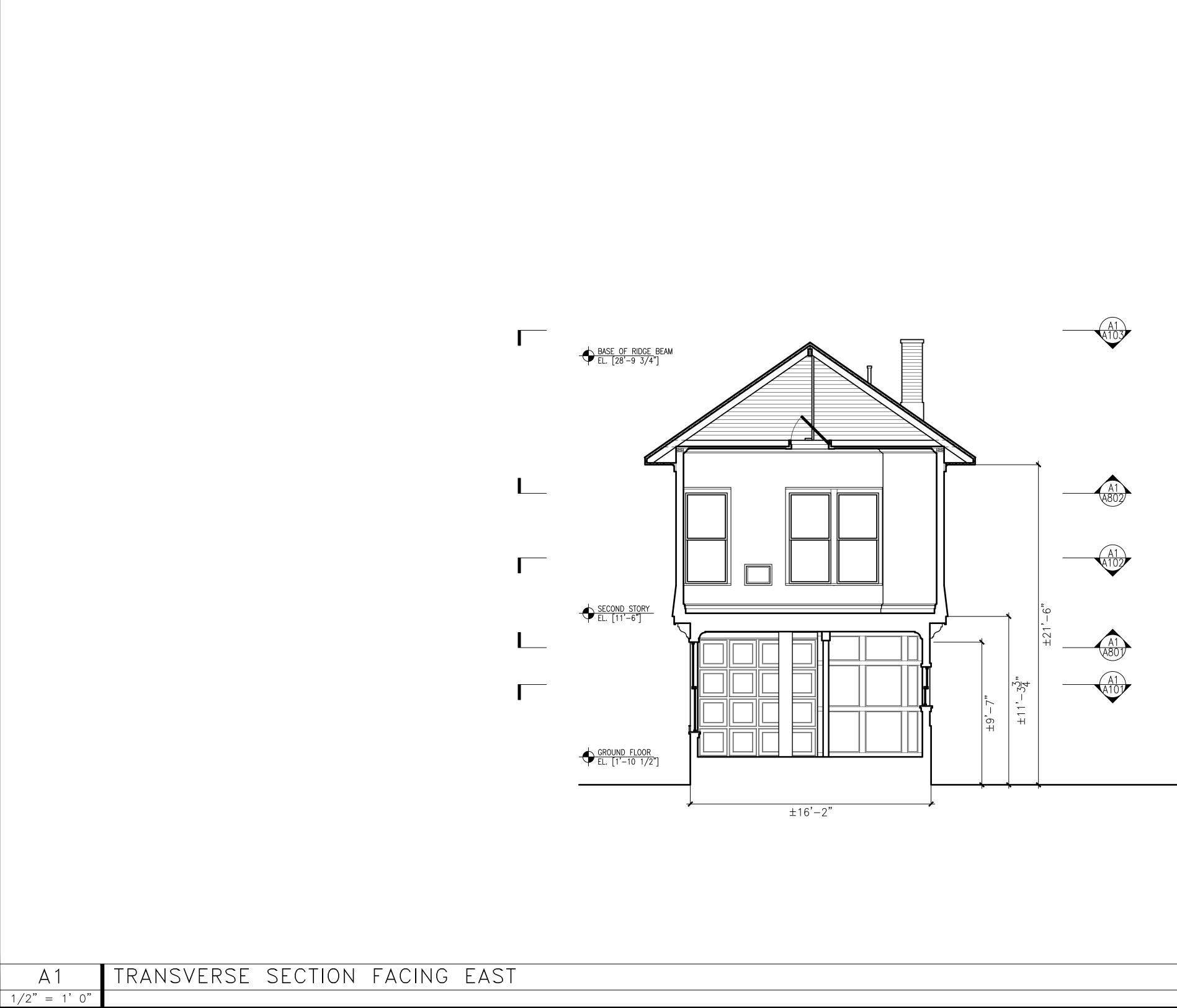
MATERIAL KEY		EASTON ARCHITECTS
CONDITION:		20 WEST 44TH STREET, SUITE 604 NEW YORK, NY 10036 212-779-9570 TEL
	GRAPHIC	OWNERSHIP AND USE OF DOCUMENTS:
BRICK		DRAWINGS AND SPECIFICATIONS AS INSTRUMENTS OF PROFESSIONAL SERVICE ARE AND SHALL REMAIN THE PROPERTY OF THE ARCHITECT. THESE DOCUMENTS ARE NOT TO BE USED IN WHOLE OR IN PART, FOR ANY OTHER PROJECTS OR PURPOSES, OR BY ANY OTHER PARTIES, THAN THOSE PROPERLY AUTHORIZED BY CONTRACT. WITHOUT THE SPECIFIC WRITTEN AUTHORIZATION OF EASTON ARCHITECTS, LLP.
ASPHALT SHINGLES		
WOOD SHINGLES		
WOOD	?//\\\\\//////////////////////////////	
CONCRETE		
EXTERIOR-GRADE GYPSUM	$\begin{array}{cccccccccccccccccccccccccccccccccccc$	
ASPHALT/GRAVEL FILL		
AREA NOT ACCESSIBLE FOR SURVEY		
ELEMENTS NOT ACCESSIBLE FOR SURVEY		
		Image: Control of the second secon
		NASSAU TOWER MEASURED DRAWINGS 71 MAIN STREET, MINEOLA, NY 11501 EXISTING CONDITIONS EAST ELEVATION SEAL & SIGNATURE DATE: 10/23/18 PROJECT No: 1814 DRAWING BY: TD CHK BY: LE DWG No: A 201
		A-204



MATERIAL KEY		EASTONARCHITECTS 20 WEST 44TH STREET, SUITE 604
CONDITION:	GRAPHIC	20 WEST 44TH STREET, SUITE 604 NEW YORK, NY 10036 212-779-9570 TEL
BRICK		OWNERSHIP AND USE OF DOCUMENTS: DRAWINGS AND SPECIFICATIONS AS INSTRUMENTS OF PROFESSIONAL SERVICE ARE AND SHALL REMAIN THE PROPERTY OF THE ARCHITECT. THESE DOCUMENTS ARE NOT TO BE USED IN WHOLE OR IN PART, FOR ANY OTHER PROJECTS OR PURPOSES, OR BY ANY OTHER PARTIES, THAN THOSE PROPERLY AUTHORIZED BY CONTRACT.
ASPHALT SHINGLES		WITHOUT THE SPECIFIC WRITTEN AUTHORIZATION OF EASTON ARCHITECTS, LLP.
WOOD SHINGLES		
WOOD	?//@\ <i>\\</i> //\@\\\///\@\\\///\@\\	
CONCRETE		
EXTERIOR-GRADE GYPSUM	$\begin{array}{c} \cdot & \cdot & \cdot & \cdot & \cdot & \cdot & \cdot \\ + & + & + & + & + & + \\ + & + & + & +$	
ASPHALT/GRAVEL FILL		
AREA NOT ACCESSIBLE FOR SURVEY		
ELEMENTS NOT ACCESSIBLE FOR SURVEY		
		01 SHPO SUBMISSION 09/11/18
		PROJECT NASSAU TOWER MEASURED DRAWINGS 71 MAIN STREET, MINEOLA, NY 11501 MEASURED DRAWINGS LONGITUDINAL SECTION FACING SOUTH SEAL & SIGNATURE DATE: 10/23/18 PROJECT No: 1814 DRAWING BY: TD CHK BY: LE DWG No:
		A-301
		9 OF 18

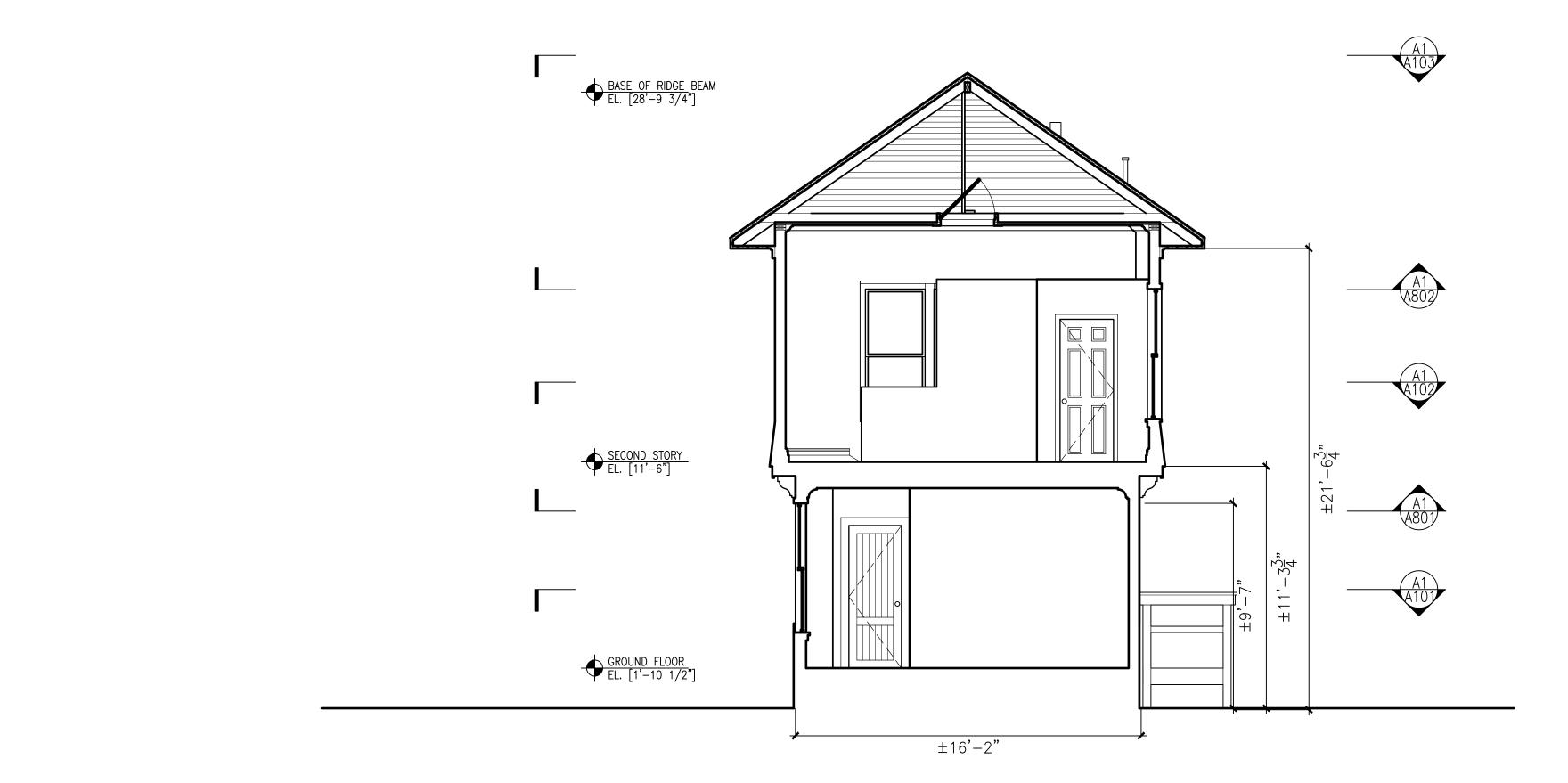


		EASTON ARCHITECTS
		20 WEST 44TH STREET, SUITE 604 NEW YORK, NY 10036
CONDITION:	GRAPHIC	212-779-9570 TEL
BRICK		OWNERSHIP AND USE OF DOCUMENTS: DRAWINGS AND SPECIFICATIONS AS INSTRUMENTS OF PROFESSIONAL SERVICE ARE AND SHALL REMAIN THE PROPERTY OF THE ARCHITECT. THESE DOCUMENTS ARE NOT TO BE USED IN WHOLE OR IN PART, FOR ANY OTHER PROJECTS OR PURPOSES, OR BY ANY OTHER PARTIES, THAN THOSE PROPERLY AUTHORIZED BY CONTRACT. WITHOUT THE SPECIFIC WRITTEN AUTHORIZATION OF EASTON ARCHITECTS, LLP.
ASPHALT SHINGLES		WITHOUT THE SPECIFIC WRITTEN AUTHORIZATION OF EASTON ARCHITECTS, LLP.
WOOD SHINGLES		
WOOD		
CONCRETE		
EXTERIOR-GRADE GYPSUM	$\begin{array}{c} \cdot & \cdot & \cdot & \cdot & \cdot & \cdot \\ + & + & + & + & + & + \\ + & + & + & +$	
ASPHALT/GRAVEL FILL		
AREA NOT ACCESSIBLE FOR SURVEY		
ELEMENTS NOT ACCESSIBLE FOR SURVEY		
		01 SHPO SUBMISSION 09/11/18
		PROJECT NASSAU TOWER
		MEASURED DRAWINGS
		71 MAIN STREET, MINEOLA, NY 11501
		MEASURED DRAWINGS LONGITUDINAL SECTION
		FACING NORTH
		SEAL & SIGNATURE DATE: 10/23/18 PROJECT No: 1814
		DRAWING BY: TD CHK BY: LE
		DWG No: A-302
		10 OF 18

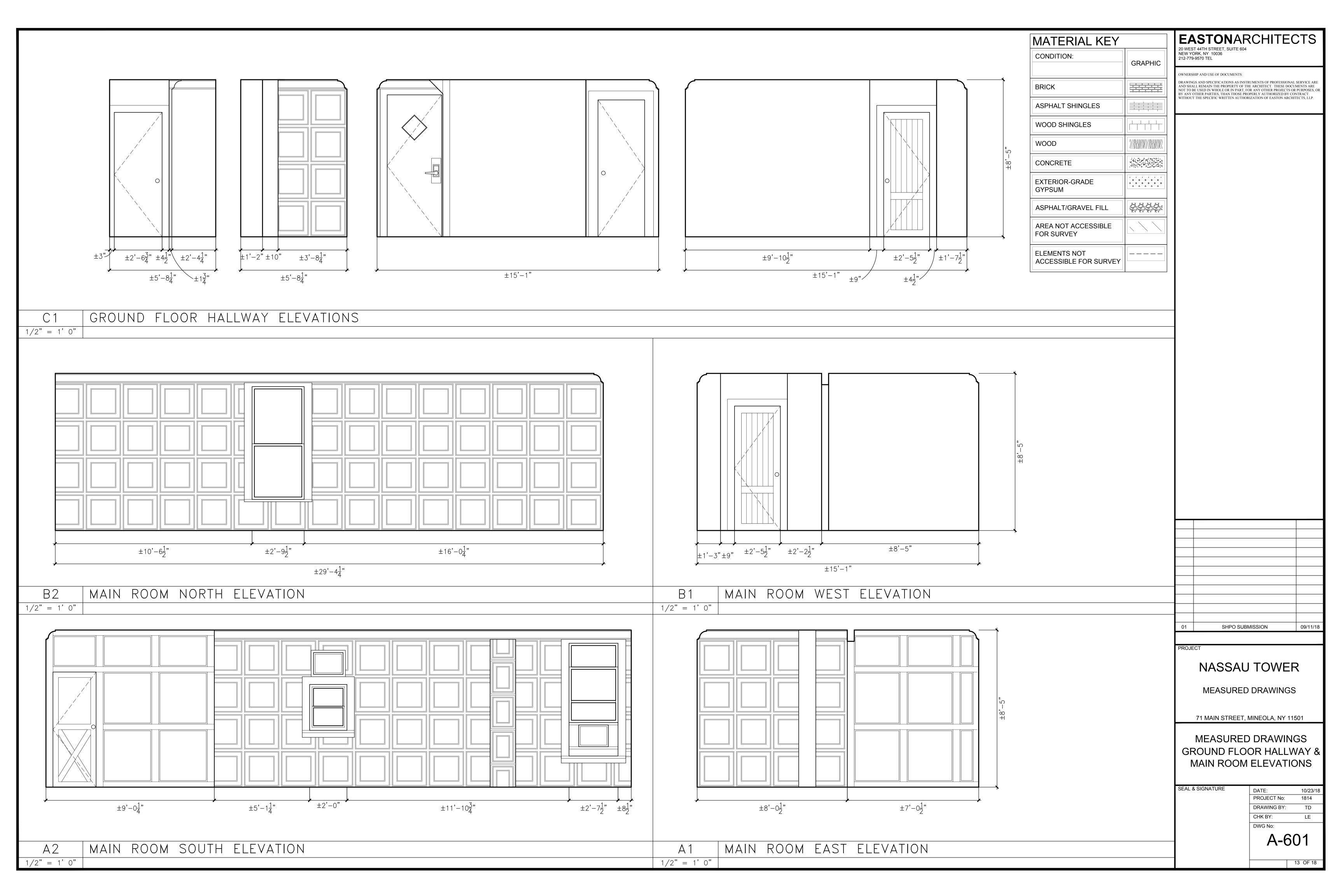


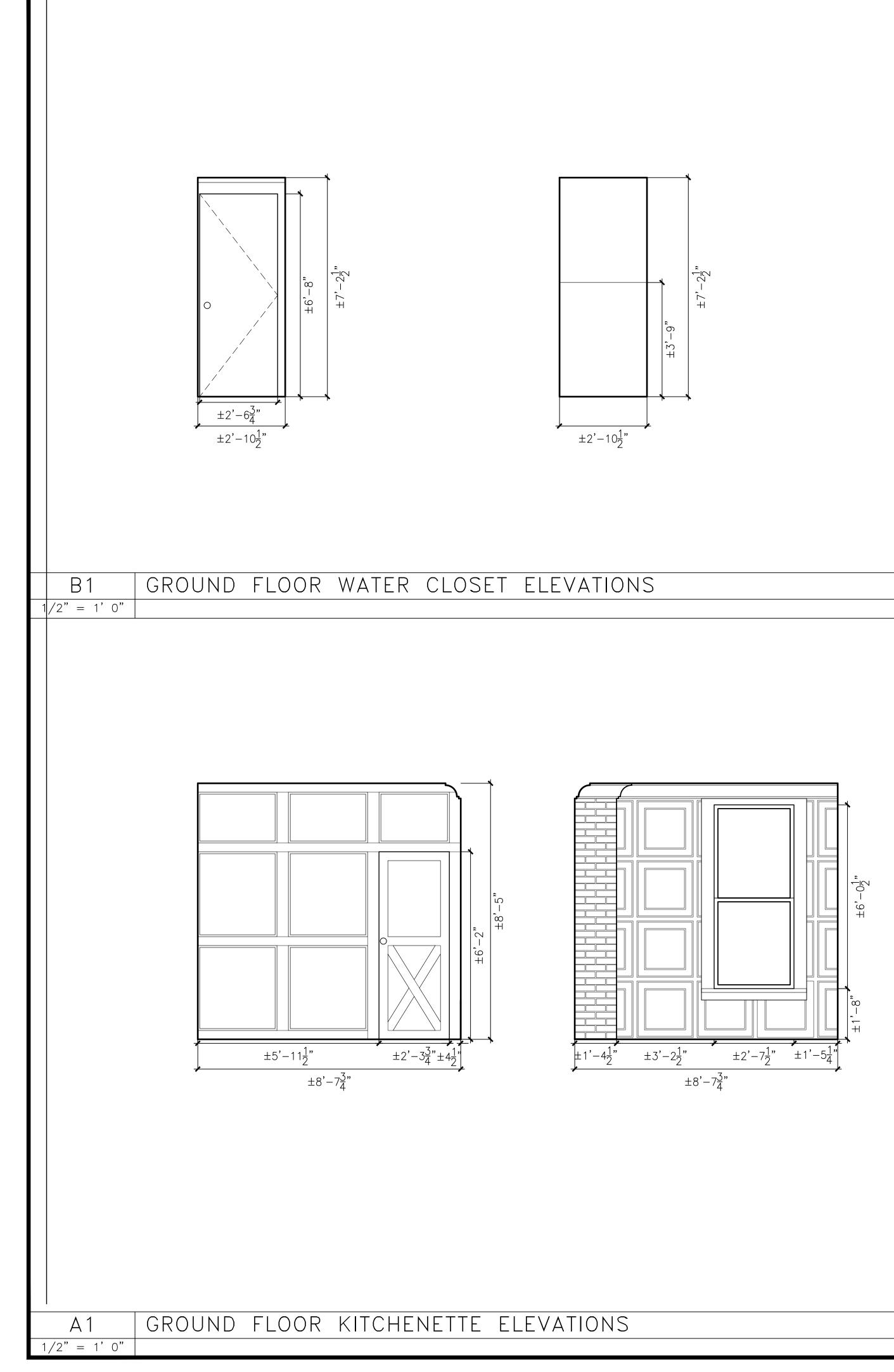
MATERIAL KEY		EASTON ARCHITECTS
CONDITION:	GRAPHIC	20 WEST 44TH STREET, SUITE 604 NEW YORK, NY 10036 212-779-9570 TEL
BRICK		OWNERSHIP AND USE OF DOCUMENTS: DRAWINGS AND SPECIFICATIONS AS INSTRUMENTS OF PROFESSIONAL SERVICE ARE AND SHALL REMAIN THE PROPERTY OF THE ARCHITECT. THESE DOCUMENTS ARE
ASPHALT SHINGLES		NOT TO BE USED IN WHOLE OR IN PART, FOR ANY OTHER PROJECTS OR PURPOSES, OR BY ANY OTHER PARTIES, THAN THOSE PROPERLY AUTHORIZED BY CONTRACT. WITHOUT THE SPECIFIC WRITTEN AUTHORIZATION OF EASTON ARCHITECTS, LLP.
WOOD SHINGLES		
WOOD SHINGLES		
CONCRETE		
EXTERIOR-GRADE		
GYPSUM		
ASPHALT/GRAVEL FILL		
AREA NOT ACCESSIBLE FOR SURVEY		
ELEMENTS NOT ACCESSIBLE FOR SURVEY		
		01 SHPO SUBMISSION 09/11/18
		PROJECT NASSAU TOWER
		MEASURED DRAWINGS
		71 MAIN STREET, MINEOLA, NY 11501
		MEASURED DRAWINGS
		TRANSVERSE SECTION FACING EAST
		SEAL & SIGNATURE DATE: 10/23/18
		PROJECT No: 1814 DRAWING BY: TD
		CHK BY: LE DWG No:
		A-303
		11 OF 18

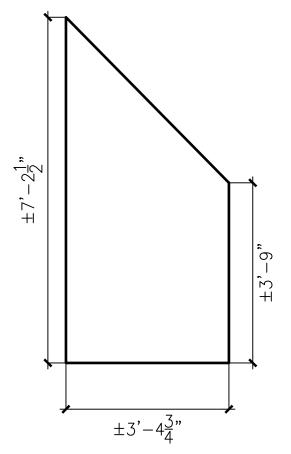


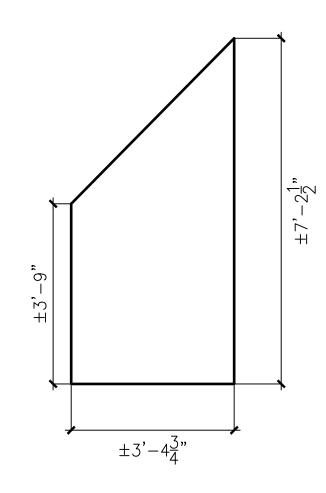



MATERIAL KEY		EASTON ARCHITECTS
CONDITION:		20 WEST 44TH STREET, SUITE 604 NEW YORK, NY 10036 212-779-9570 TEL
	GRAPHIC	OWNERSHIP AND USE OF DOCUMENTS:
BRICK		DRAWINGS AND SPECIFICATIONS AS INSTRUMENTS OF PROFESSIONAL SERVICE ARE AND SHALL REMAIN THE PROPERTY OF THE ARCHITECT. THESE DOCUMENTS ARE NOT TO BE USED IN WHOLE OR IN PART, FOR ANY OTHER PROJECTS OR PURPOSES, OR BY ANY OTHER PARTIES, THAN THOSE PROPERLY AUTHORIZED BY CONTRACT.
ASPHALT SHINGLES		WITHOUT THE SPECIFIC WRITTEN AUTHORIZATION OF EASTON ARCHITECTS, LLP.
WOOD SHINGLES		
WOOD		
CONCRETE		
EXTERIOR-GRADE GYPSUM		
ASPHALT/GRAVEL FILL		
AREA NOT ACCESSIBLE FOR SURVEY		
ELEMENTS NOT ACCESSIBLE FOR SURVEY		
		01 SHPO SUBMISSION 09/11/18
		PROJECT
		NASSAU TOWER
		MEASURED DRAWINGS
		71 MAIN STREET, MINEOLA, NY 11501
		MEASURED DRAWINGS TRANSVERSE SECTION FACING WEST
		SEAL & SIGNATURE DATE: 10/23/18
		DATE.10/23/18PROJECT No:1814DRAWING BY:TDCHK BY:LE
		DWG No: A-304
		12 OF 18

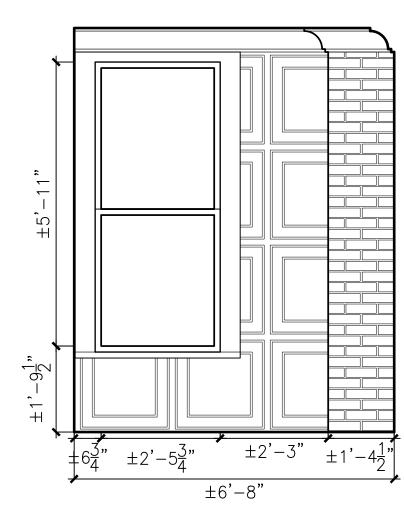




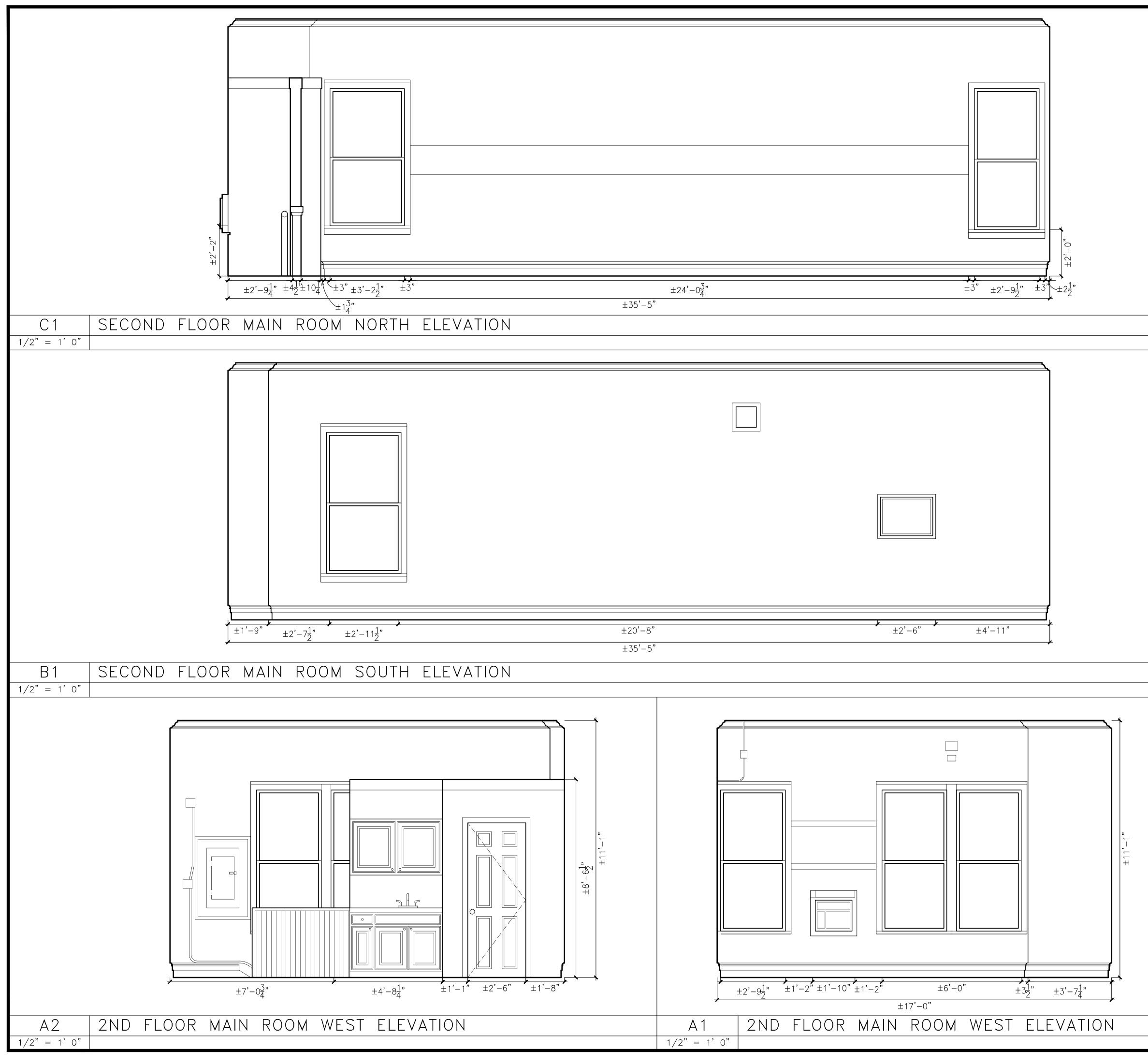




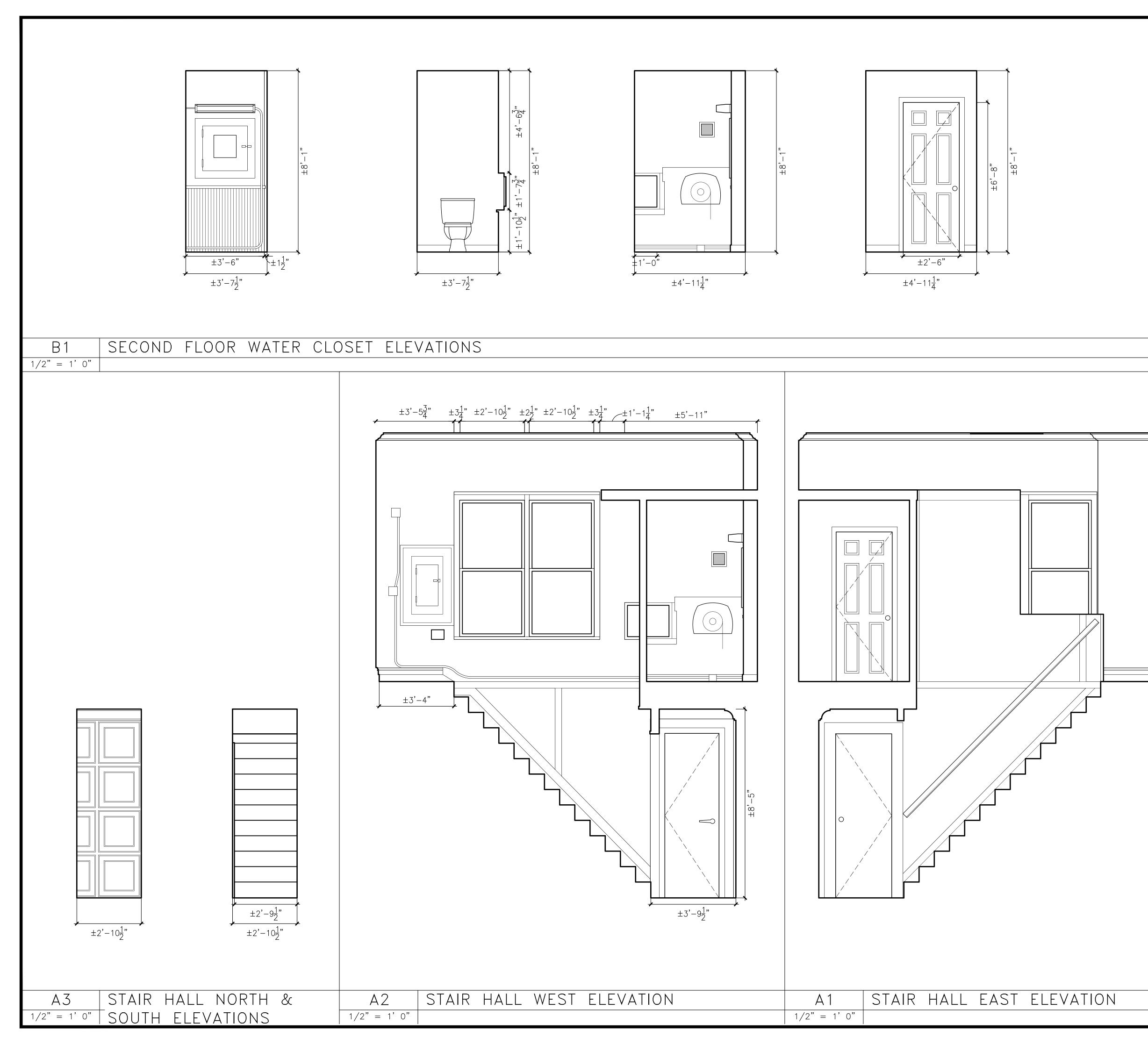




MATERIAL KEY CONDITION:		20 WES NEW YO	STONAR IT 44TH STREET, SUITE 604 DRK, NY 10036 -9570 TEL	CHITE	CTS
BRICK	GRAPHIC	DRAWING AND SHA	HIP AND USE OF DOCUMENTS: GS AND SPECIFICATIONS AS INSTR LL REMAIN THE PROPERTY OF TH SE USED IN WHOLE OR IN PART FO	F ARCHITECT THESE DO	CUMENTS ARE
ASPHALT SHINGLES		BY ANY (WITHOUT	EE USED IN WHOLE OR IN PART, FC DTHER PARTIES, THAN THOSE PRC IT HE SPECIFIC WRITTEN AUTHOR	JPERLY AUTHORIZED BY IZATION OF EASTON ARC	CONTRACT. CHITECTS, LLP.
WOOD SHINGLES					
WOOD					
CONCRETE					
EXTERIOR-GRADE GYPSUM	$\begin{array}{c} & & & \\ & & & & \\ & & & \\ & & & & \\ & & & & \\ & & & & \\ & & & & \\ & & & & \\ & & & & \\ & & & & \\ & & & & \\ & & & & \\ & & & & \\ &$				
ASPHALT/GRAVEL FILL					
AREA NOT ACCESSIBLE FOR SURVEY					
ELEMENTS NOT ACCESSIBLE FOR SURVEY					
		01	SHPO SUBN	MISSION	09/11/18
		PROJE	NASSAU MEASURED	DRAWING	S
			71 MAIN STREET, I		
			MEASURED ROUND FLOO & WC INTERIO	R KITCHEN	NETTE
		SEAL &	& SIGNATURE	DATE: PROJECT No:	10/23/18 1814
				DRAWING BY: CHK BY:	TD LE
				DWG No:	602
					14 OF 18

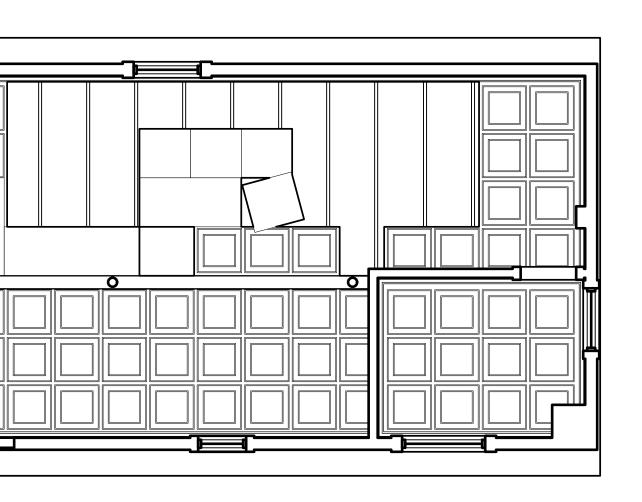


PROJECT NASSAU TOWER MEASURED DRAWINGS 71 MAIN STREET, MINEOLA, NY 11501 MEASURED DRAWINGS 2ND FLOOR MAIN ROOM INTERIOR ELEVATIONS						סדי
			20 WES NEW YO	T 44TH STREET, SUITE 604 DRK, NY 10036	CHIE	515
		GRAPHIC	<u> </u>			
	BRICK		AND SHA	LL REMAIN THE PROPERTY OF TH	IE ARCHITECT THESE DOCU	MENTS ARE
	ASPHALT SHINGLES					
	WOOD SHINGLES					
	WOOD	?//\\\\\\\\\\\\\\\\\\\\\\\\\\\\\\\\\\\				
SYPSUM ASTMALTORAVEL FILL PRO SURVEY ELEMENTS NOT ACCESSBILE FOR SURVEY ACCESSBILE FOR SURVEY ACCESSBIL ACCESSBILE FOR SURVEY ACCESSBILE FOR SURVEY ACCESSBILE ACCESSBILE FOR SURVEY ACCESSBILE ACCESSBILE FOR SURVEY ACCESSBILE ACCESSBILE FOR SURVEY ACCESSBILE	CONCRETE					
		$\begin{bmatrix} \cdot & \cdot & \cdot & \cdot & \cdot & \cdot & \cdot \\ + & + & + & + & + & + \\ + & + & + & +$				
	ASPHALT/GRAVEL FILL					
PROJECT NASSAU TOWER MEASURED DRAWINGS 71 MAIN STREET, MINEOLA, NY 11501 MEASURED DRAWINGS 2ND FLOOR MAIN ROOM INTERIOR ELEVATIONS SEAL & SIGNATURE DATE: 10/23/18 PROJECT NO: 1814 DRAWING BY: TD CHK BY: LE DWG NO:						
NASSAU TOWER MEASURED DRAWINGS 71 MAIN STREET, MINEOLA, NY 11501 MEASURED DRAWINGS 2ND FLOOR MAIN ROOM INTERIOR ELEVATIONS SEAL & SIGNATURE DATE: 10/23/18 PROJECT No: 1814 DRAWING BY: TD CHK BY: LE DWG No:			01	SHPO SUBI	VISSION	09/11/18
PROJECT No: 1814 DRAWING BY: TD CHK BY: LE DWG No:				NASSAU MEASURED 71 MAIN STREET, I MEASURED 2ND FLOOR	DRAWINGS	501 GS OM
15 OF 18			SEAL 8	SIGNATURE	PROJECT No: DRAWING BY: CHK BY: DWG No: A-6(тр LE)3



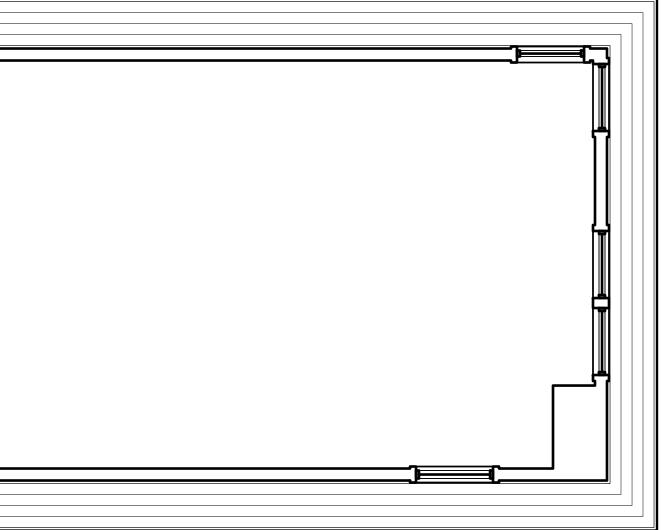
	MATERIAL KEY			STON AR	CHITE	CTS
	CONDITION:	GRAPHIC	20 WEST NEW YO 212-779-9	⁴ 4TH STREET, SUITE 604 RK, NY 10036 9570 TEL		
	BRICK		DRAWING AND SHAI	IP AND USE OF DOCUMENTS: S AND SPECIFICATIONS AS INSTR L REMAIN THE PROPERTY OF THI L ISED IN WHOLE OR IN PART FO	E ARCHITECT THESE DOCU	MENTS ARE
	ASPHALT SHINGLES		BY ANY O' WITHOUT	USED IN WHOLE OR IN PART, FO THER PARTIES, THAN THOSE PRO THE SPECIFIC WRITTEN AUTHOR	PERLY AUTHORIZED BY CO IZATION OF EASTON ARCHI	NTRACT. TECTS, LLP.
	WOOD SHINGLES					
	WOOD	·····				
	CONCRETE					
	EXTERIOR-GRADE GYPSUM					
	ASPHALT/GRAVEL FILL					
	AREA NOT ACCESSIBLE					
	FOR SURVEY					
	ELEMENTS NOT ACCESSIBLE FOR SURVEY					
ر						
+ 						
			01	SHPO SUBN	IISSION	09/11/18
			PROJE	CT		
				NASSAU	TOWEF	R
				MEASURED		
				71 MAIN STREET, N	MINEOLA, NY 11	501
				MEASURED		GS
			2	ND FLOOR S TER CLOSE	STAIR HAI	_L &
				SIGNATURE	DATE:	10/23/18
					PROJECT No: DRAWING BY:	1814 TD
					CHK BY: DWG No:	LE
					A-60	04
						16 OF 18

Α1	GROUND	FLOOR	REFLECTED	CEILING	
A 1 1/2" = 1'0"	GROUND	FLOOR	REFLECTED	CEILING	PLAN



MATERIAL KEY		EASTONARCHITECTS 20 WEST 44TH STREET, SUITE 604
CONDITION:	GRAPHIC	NEW YORK, NY 10036 212-779-9570 TEL
BRICK		OWNERSHIP AND USE OF DOCUMENTS: DRAWINGS AND SPECIFICATIONS AS INSTRUMENTS OF PROFESSIONAL SERVICE A AND SHALL REMAIN THE PROPERTY OF THE ARCHITECT. THESE DOCUMENTS ARE NOT TO BE USED IN WHOLE OR IN PART, FOR ANY OTHER PROJECTS OR PURPOSES NOT TO BE DEPENDENT FUNCTION FOR THE PURPOSE AND CONTROL FOR THE PURPOSE.
ASPHALT SHINGLES		BY ANY OTHER PARTIES, THAN THOSE PROPERLY AUTHORIZED BY CONTRACT. WITHOUT THE SPECIFIC WRITTEN AUTHORIZATION OF EASTON ARCHITECTS, LLP.
WOOD SHINGLES		
WOOD	7/10/19/10/10/19/19/10/1	
CONCRETE		
EXTERIOR-GRADE GYPSUM		
ASPHALT/GRAVEL FILL		
AREA NOT ACCESSIBLE FOR SURVEY		
ELEMENTS NOT ACCESSIBLE FOR SURVEY		
		01 SHPO SUBMISSION 09/11/
		PROJECT NASSAU TOWER MEASURED DRAWINGS 71 MAIN STREET, MINEOLA, NY 11501
		MEASURED DRAWINGS REFLECTED CEILING PLAN GROUND FLOOR
		SEAL & SIGNATURE DATE: 10/23/ PROJECT No: 1814 DRAWING BY: TD
		CHK BY: LE DWG No:
	Пъп	- A-801
	$\langle \langle \rangle / I \rangle$	17 OF 1

A 1	SECOND	FLOOR	REFLE	CTED	CEILING	PLAN	
1/2" = 1'0"							



CONDITION:	GRAPHIC	20 WEST 44TH STREET, SUITE 604 NEW YORK, NY 10036 212-779-9570 TEL	CHITE	S ال
		OWNERSHIP AND USE OF DOCUMENTS: DRAWINGS AND SPECIFICATIONS AS INSTR	UMENTS OF PROFESSIONAL	L SERVICE ADE
BRICK		DRAWINGS AND SPECIFICATIONS AS INSTR AND SHALL REMAIN THE PROPERTY OF THI NOT TO BE USED IN WHOLE OR IN PART, FO BY ANY OTHER PARTIES, THAN THOSE PRO WITHOUT THE SPECIFIC WRITTEN AUTHORI	E ARCHITECT. THESE DOCU R ANY OTHER PROJECTS OF	UMENTS ARE R PURPOSES OR
ASPHALT SHINGLES				
WOOD SHINGLES				
WOOD	?//8\ <i>\\///\</i> ///8\ <i>\\///\</i> //			
CONCRETE				
EXTERIOR-GRADE GYPSUM				
ASPHALT/GRAVEL FILL				
AREA NOT ACCESSIBLE FOR SURVEY				
ELEMENTS NOT ACCESSIBLE FOR SURVEY				
		01 SHPO SUBM	4ISSION	09/11/18
		PROJECT NASSAU		
		PROJECT	TOWEF	2
		PROJECT	TOWEF DRAWINGS	२ ३
		PROJECT NASSAU MEASURED 71 MAIN STREET, M MEASURED REFLECTED (TOWEF DRAWINGS MINEOLA, NY 11	R 501 GS
		PROJECT NASSAU MEASURED 71 MAIN STREET, M MEASURED REFLECTED (TOWEF DRAWINGS MINEOLA, NY 112 DRAWING CEILING F DFLOOR	R 501 GS PLAN 10/23/18 1814
		PROJECT NASSAU MEASURED 71 MAIN STREET, M MEASURED REFLECTED (SECONE	TOWEF DRAWINGS MINEOLA, NY 11 DRAWING CEILING F D FLOOR	R 501 GS PLAN 10/23/18
		PROJECT NASSAU MEASURED 71 MAIN STREET, M MEASURED REFLECTED (SECONE	TOWEF DRAWINGS MINEOLA, NY 112 DRAWING EILING F DFLOOR DATE: PROJECT No: DRAWING BY: CHK BY:	R 501 GS PLAN 10/23/18 1814 TD LE